Read

Edit | View history

Search Wikipedia

**Malheur County** 

**U.S.** county

Coordinates: 43.21°N 117.63°W

The Free Encyclopedia

Main page Contents

**Current events** 

Random article

About Wikipedia Contact us

Donate

Contribute

Learn to edit

Community portal

Recent changes Upload file

What links here

Special pages

Permanent link Page information

Cite this page

Wikidata item

Print/export

Download as PDF

Printable version

In other projects

Languages

Deutsch Español

Wikimedia Commons

O

Related changes

Help

## Malheur County, Oregon

Article Talk

From Wikipedia, the free encyclopedia

This article is about the Oregon county. For other uses of the word "Malheur", see Malheur.

Statistical Area. It is included in the eight-county definition of Eastern Oregon.

Malheur County (pronounce:/mæll hɪər/) is one of the 36 counties in the U.S. state of Oregon. As of the 2010 census, the population was 31,313.<sup>[1]</sup> Its county seat is Vale,<sup>[2]</sup> and its largest city is Ontario. The county was named after the Malheur River,

which runs through the county. The word "malheur" is French for misfortune or tragedy. [3] Malheur County is included in the Ontario, Oregon Micropolitan Statistical Area, which is also included in the Boise Combined

Contents [hide] 1 History 2 Geography 2.1 Adjacent counties 2.2 National protected areas

2.3 Highways 2.4 Railroads

2.5 Time zones

3 Demographics 3.1 2000 census

3.2 2010 census 4 Politics

5 Economy

6 Communities

6.1 Cities

6.2 Census-designated places 6.3 Other unincorporated communities

6.4 Ghost towns 7 See also

8 References

9 External links

History [edit]

Malheur County was created February 17, 1887, from the southern territory of Baker County. It was first settled by miners and stockmen in the early 1860s. The discovery of gold in 1863 attracted further development, including settlements and ranches. Basques settled in the region in the 1890s and were mainly engaged in sheep raising. [citation needed]

Français Limburgs Nederlands Plattdüütsch Türkçe ردو

中文 攻 33 more

Edit links

Geography [edit]

According to the United States Census Bureau, the county has a total area of 9,930 square miles (25,700 km<sup>2</sup>), of which 9,888 square miles (25,610 km<sup>2</sup>) is land and 42 square miles (110 km<sup>2</sup>) (0.4%) is water. [4] It is the second-largest county in Oregon by area and the only county in Oregon in the Mountain Time Zone.

Baker County - north/Pacific Time Border

Adjacent counties [edit]

 Washington County, Idaho - northeast • Payette County, Idaho - east

Grant County - northwest/Pacific Time Border

 Canyon County, Idaho - east Owyhee County, Idaho - east

• Humboldt County, Nevada - south • Harney County - west/Pacific Time Border

• Deer Flat National Wildlife Refuge (part) Malheur National Forest (part)

National protected areas [edit]

 Whitman National Forest (part) See also: Bully Creek Reservoir

Highways [edit]

**26** US 26

• 30 US 30

• **84** I-84 • 20 US 20

30 US 30 Bus.

**95** US 95 **52** OR 52

**78** OR 78 • 201 OR 201

Railroads [edit]

Oregon Eastern Railroad

Pillars of Rome, near Rome

## Time zones [edit] Further information: Time in Oregon Malheur County is one of the few counties in the United States with two time zones. Most of the county is in the Mountain Time Zone, but a small portion in the south is in the Pacific Time Zone. Demographics [edit]

2000 census [edit] As of the census<sup>[10]</sup> of 2000, there were 31,615 people, 10,221 households, and 7,348 families living in the county. The population density was

of the county was:

• 75.78% White

• 1.22% Black or African American

• 1.02% Native American

2010 census [edit]

of those age 65 or over.[16]

senator John Lim over Ron Wyden.

Politics [edit]

• 1.96% Asian 0.08% Pacific Islander 17.38% from other races 2.56% from two or more races

25.62% of the population were Hispanic or Latino of any race. 14.2% were of German, 10.5% English, 8.4% American and 6.9% Irish ancestry.

3 people per square mile (1.2/km<sup>2</sup>). There were 11,233 housing units at an average density of 1 per square mile (0.4/km<sup>2</sup>). The racial makeup

There were 10,221 households, out of which 36.20% had children under the age of 18 living with them, 57.30% were married couples living together, 10.40% had a female householder with no husband present, and 28.10% were non-families. 23.70% of all households were made up of individuals,

79.4% spoke English and 19.4% Spanish as their first language.

females age 18 and over, there were 121.20 males.

3.28. In the county, the population was spread out, with 27.60% under the age of 18, 10.60% from 18 to 24, 27.20% from 25 to 44, 21.00% from 45 to 64, and 13.70% who were 65 years of age or older. The median age was 34 years. For every 100 females, there were 116.00 males. For every 100

and 12.00% had someone living alone who was 65 years of age or older. The average household size was 2.77 and the average family size was

\$25,489 versus \$21,764 for females. The per capita income for the county was \$13,895. About 14.60% of families and 18.60% of the population were below the poverty line, including 25.80% of those under age 18 and 11.60% of those age 65 or over. Malheur County is the poorest county in Oregon. [11] As of 2008, 21% of its residents live in poverty. [12]

The median income for a household in the county was \$30,241, and the median income for a family was \$35,672. Males had a median income of

As of the 2010 United States Census, there were 31,313 people, 10,411 households, and 7,149 families living in the county. [13] The population density was mile (1.2/km²). There were 11,692 housing units at an average density of 1.2 per square mile (0.46/km²). The racial makeup of the county was 77.5% American Indian, 1.2% black or African American, 0.1% Pacific islander, 15.5% from other races, and 2.9% from two or more races. Those of Hispanic or

of the population.<sup>[13]</sup> In terms of ancestry, 16.2% were German, 11.9% were English, 10.3% were Irish, and 9.9% were American.<sup>[15]</sup>

age was 36.2 years.<sup>[13]</sup> The median income for a household in the county was \$39,144 and the median income for a family was \$46,136. Males had a median income of \$33,234 versus \$27,883 for females. The per capita income for the county was \$16,335. About 15.2% of families and 22.7% of the population were below the poverty line, including 27.1% of those under age 18 and 10.5%

statistics do not include write-in votes.<sup>[18]</sup> These numbers show a small shift towards the Democratic candidate when compared to the 2004 presidential election, in which 74.9% of Malheur Country voters voted for George W. Bush, while 23.8% voted for John Kerry, and 1.3% of voters either voted for a third-party candidate or wrote in a candidate.[19] Malheur County is one of the dominant Republican counties in Oregon when it comes to presidential elections. It was one of only two counties in Oregon to give the majority of its vote to Barry Goldwater and has favored the Republican candidate for decades.<sup>[20]</sup> The last Democratic candidate to carry the county was Franklin D. Roosevelt in 1940.<sup>[21]</sup> Further every

Republican candidate since 1996 has received more than 60% of the county's vote. [22] Malheur County is also one of the

most reliably Republican counties in state elections, for example in the 1998 gubernatorial election it was the only county to

vote for Bill Sizemore instead of John Kitzhaber, and in the 1998 U.S. Senate election, it was the only county to vote for state

Like all counties in eastern Oregon, the majority of registered voters who are part of a political party in Malheur County are

members of the Republican Party. In the 2008 presidential election, 69.10% of Malheur County voters voted for Republican

John McCain, while 28.47% voted for Democrat Barack Obama and 2.42% of voters voted for a third-party candidate. These

As part of Oregon's 2nd congressional district it has been represented by Republican Cliff Bentz since 2021. At the state level, Malheur County is within Oregon's 30th Senate district, represented by Republican Lynn Findley. In the Oregon House of Representatives 60th district it is represented by Republican Mark Owens. Presidential elections results Economy [edit] The county is 94% rangeland, with the Bureau of Land Management controlling 72% of the land. Irrigated fields in the county's northeast corner, known as Western Treasure Valley, are

the center of intensive and diversified farming. Malheur County's economy also depends on tourism. The county's two largest employers are Heinz of Ontario, a potato processor branded as Ore-Ida, and the Snake River Correctional Institution, five miles northwest of Ontario. [12] Communities [edit]

 Ontario Vale (county seat) Census-designated places [edit]

Jonesboro

Owyhee

Riverside

Payette Junction

McDermitt, Nevada-Oregon

 Juntura Other unincorporated communities [edit]

Cities [edit]

Jordan Valley

Adrian

Nyssa

Annex Brogan Harper

Arock

Basque

Beulah Brogan Burns Junction

Ghost towns [edit]

 Inskip Station Leslie Gulch

See also [edit]

References [edit]

 Malheur Westfall

• Malheur Enterprise, local newspaper of public record

Cairo

Crowley

Danner

Ironside

• National Register of Historic Places listings in Malheur County, Oregon

Jamieson

original do on June 20, 2011. Retrieved November 15, 2013. 2. ^ "Find a County" 2. National Association of Counties. Retrieved June 7, 2011. 3. ^ "malheur - traduction - Dictionnaire Français-Anglais WordReference.com" 配.

Retrieved February 26, 2015.

Wikimedia Commons has media related to Malheur

This page was last edited on 3 March 2021, at 05:02 (UTC).

the Wikimedia Foundation, Inc., a non-profit organization.

County, Oregon.

Authority control 🖋

V • T • E

V.T.E

8. ^ Forstall, Richard L., ed. (March 27, 1995). "Population of Counties by Decennial Census: 9. ^ "Census 2000 PHC-T-4. Ranking Tables for Counties: 1990 and 2000" [] (PDF). United

5. ^ "Population and Housing Unit Estimates" ₽. Retrieved March 26, 2020.

www.wordreference.com (in French). Retrieved April 11, 2018.

- States Census Bureau. April 2, 2001. Retrieved February 26, 2015. 10. ^ "U.S. Census website" &. United States Census Bureau. Retrieved January 31, 2008.
- 13. ^ a b c "DP-1 Profile of General Population and Housing Characteristics: 2010 Demographic 2020. Retrieved February 23, 2016.
- External links [edit] • Information about Malheur County & from Oregon State University Malheur Experiment Station
- 1. ^ a b "State & County QuickFacts" . United States Census Bureau. Archived from the from the original on February 13, 2020. Retrieved February 23, 2016.
  - 1900 to 1990" d. United States Census Bureau. Retrieved February 26, 2015.

4. ^ "2010 Census Gazetteer Files" &. United States Census Bureau. August 22, 2012.

6. ^ "U.S. Decennial Census" . United States Census Bureau. Retrieved February 26, 2015. 7. A "Historical Census Browser" & University of Virginia Library. Retrieved February 26, 2015.

- 11. ^ U.S. Census Data & Archived & September 23, 2015, at the Wayback Machine 12. ^ a b Jacklet, Ben (April 2008). "Prisontown myth" ₺. Oregon Business magazine. Archived from the original on December 2, 2008. Retrieved March 25, 2008.
  - Profile Data" & United States Census Bureau. Archived from the original & on February 13.
- 14. ^ "Population, Housing Units, Area, and Density: 2010 County" & United States Census Bureau. Archived from the original on February 13, 2020. Retrieved February 23, 2016. 15. ^ "DP02 SELECTED SOCIAL CHARACTERISTICS IN THE UNITED STATES - 2006-2010 American Community Survey 5-Year Estimates" & United States Census Bureau. Archived

16. ^ "DP03 SELECTED ECONOMIC CHARACTERISTICS - 2006-2010 American Community

Survey 5-Year Estimates" 妃. United States Census Bureau. Archived from the original & on

18. ^ "Archived copy" ₽. Archived from the original ₽ on August 4, 2012. Retrieved April 21, 2009. Retrieved on 4/21/09 19. ^ http://www.city-data.com/county/Malheur\_County-OR.html ☑ Retrieved on 4/21/09 20. ^ David Leip's Presidential Atlas (Maps for Oregon by election) ₽

22. ^ The New York Times electoral map (Zoom in on Oregon) &

February 13, 2020. Retrieved February 23, 2016.

21. ^ Geographie Electorale ☑

Retrieved April 11, 2018.

Rockville

Willowcreek

Rome

23. ^ Leip, David. "Dave Leip's Atlas of U.S. Presidential Elections" . uselectionatlas.org.

Categories: Oregon counties | Malheur County, Oregon | Ontario, Oregon micropolitan area | Counties in multiple time zones | Basque-American culture in Oregon 1887 establishments in Oregon | Populated places established in 1887

VIAF: 153613866 & WorldCat Identities: lccn-n81047421&

Municipalities and communities of Malheur County, Oregon, United States

State of Oregon

Malheur County Courthouse in Vale Location within the U.S. state of Oregon Oregon's location within the U.S. Coordinates: 43°13′N 117°38′W Country United States State Oregon Founded February 17, 1887 Named for Malheur River Vale Seat Largest city Ontario Area Total 9,930 sq mi (25,700 km<sup>2</sup>) Land 9,888 sq mi (25,610 km<sup>2</sup>) Water 42 sq mi (110 km<sup>2</sup>) 0.4%% Population (2010) 31,313 Total • Estimate (2019) 30,571 Density 3.2/sq mi (1.2/km<sup>2</sup>) **Time zones** UTC-7 (Mountain) primary UTC-6 (MDT) Summer (DST) UTC-8 (Pacific) southern fifth





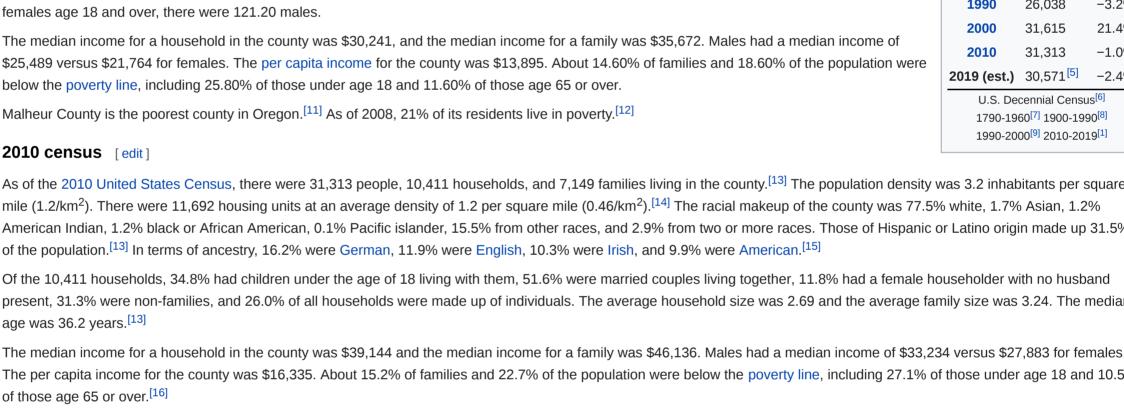
Most of Malheur County (shown in red) is in the Mountain Time Zone; a small portion in the southern part of the county is in the Pacific Time Zone along with the rest of the state of Oregon and neighboring Nevada. **Historical population** Census Pop. 1890 2,601 1900 4,203 61.6% 1910 8,601 104.6%

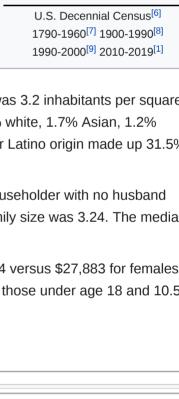
1920

1930	11,269	3.3%
1940	19,767	75.4%
1950	23,223	17.5%
1960	22,764	-2.0%
1970	23,169	1.8%
1980	26,896	16.1%
1990	26,038	-3.2%
2000	31,615	21.4%
2010	31,313	-1.0%
2019 (est.)	30,571 <sup>[5]</sup>	-2.4%
U.S. Decennial Census <sup>[6]</sup> 1790-1960 <sup>[7]</sup> 1900-1990 <sup>[8]</sup>		
$1990\text{-}2000^{[9]}\ 2010\text{-}2019^{[1]}$		
as 3.2 inhabitants per square white, 1.7% Asian, 1.2% Latino origin made up 31.5%		
useholder with no husband ily size was 3.24. The median		

10,907

26.8%





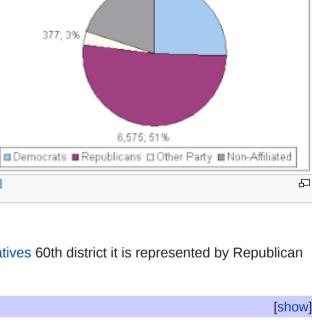
Breakdown of registered voters in Malheur

County, Oregon (as of March 2009)

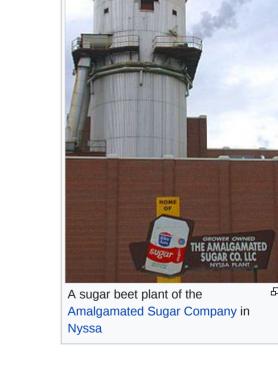
2,564; 20%

377; 3%


[17]



3,290; 26%







WIKIMEDIA

[show]

[show]

Privacy policy About Wikipedia Disclaimers Contact Wikipedia Mobile view Developers Statistics Cookie statement