文△ 50 languages ∨

Read Edit View history Tools

Beaver County

County

Old Beaver County courthouse.

Location within the U.S. state of Utah

Utah's location within the U.S.

Coordinates: 38.34°N 113.23°W

Country **State**

Founded

Seat

Area

Total

Land

Water

Total

Density

Time zone

district

Website

As of the 2010 United States Census, there were 6,629 people, 2,265

The racial makeup of the county was 89.0% white, 1.1% Asian, 1.1%

households, and 1.697 families in the county. [16] The population density was

units at an average density of 1.12 units per square mile (0.43 units/km²).[17]

2.56 people per square mile (0.99 people/km²). There were 2,908 housing

Population (2020)

• Estimate (2023)[1]

Summer (DST)

Congressional

Named for

Largest city

United States

North American beaver

tah Utah

1856

Beaver

Beaver

2,592 sq mi $(6,710 \text{ km}^2)$

2,590 sq mi

 $(6,700 \text{ km}^2)$

0.08%

7,072 7,233

2nd

2.1 sq mi (5 km²)

2.7/sq mi (1.1/km²)

UTC-7 (Mountain)

beaver.utah.gov ∠

UTC-6 (MDT)

Coordinates: 38.34°N 113.23°W

WikipediA

Search



Beaver County, Utah Article Talk

From Wikipedia, the free encyclopedia

Beaver County is a county in west central Utah, United States. As of the 2020 United States Census, the population was 7,072, [2] up from the 2010 figure of 6,629.[3] Its county seat and largest city is Beaver.[4]

The county was named for the abundance of beaver in the area. History [edit]

Explorers of European descent first visited present-day Beaver County

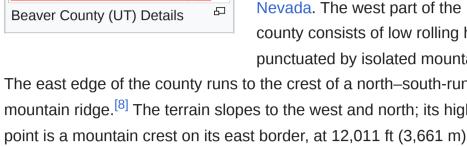
in the 1776 Domínguez-Escalante Expedition. The proposed territory of Deseret (soon changed to Utah Territory) began with the arrival of Mormon pioneers in 1847. After the immediate Great Salt Lake City area was settled, settlers moved into more outlying areas, including the future Beaver County area. The county was created by the Utah territorial legislature from a section of Iron County on January 5, 1856, before the settlement of Beaver town was founded later that year. The county was named for the animal, which was plentiful there. [5] The county boundary as delineated by that act included areas in presentday Colorado and Nevada. The defined boundary was altered on January 16, 1861, by the creation of two counties in present Nevada. The county area was effectively reduced on February 28, 1861, by the US Congress when it created Colorado Territory, taking all of the Beaver County areas east of 109 degrees longitude. The county's boundary was enlarged on January 17, 1861, by the addition of parcels from Millard, Sanpete, and St. Mary's counties. However, its west area was reduced by the creation of the Nevada Territory on July 14, 1862 (this adjustment was altered on May 5, 1866, by the action of the US Congress, effectively ceding all Beaver County area west of 114 degrees longitude to Nevada counties). The county area was also reduced on January 16, 1865, when Piute County was created from Beaver territory. [6]

Beaver County lies on the west side of Utah. Its west border abuts

A quarter of the county's workers are employed by hog processor

Smithfield Foods.^[7]

Geography [edit]



(5.4 km²) (0.08%) is water. [10]

county consists of low rolling hills punctuated by isolated mountains. The east edge of the county runs to the crest of a north-south-running mountain ridge.^[8] The terrain slopes to the west and north; its highest ASL.^[9] The county has a total area of 2,592 square miles (6,710 km²), of which 2,590 square miles (6,700 km²) is land and 2.1 square miles

the east border of the state of Nevada. The west part of the

the farming communities of Beaver and Manderfield. To the west, barren desert valleys typify the scenery, separated by mountains lightly forested with junipers. [citation needed] Adjacent counties [edit] · Lincoln County, Nevada - west • Millard County - north

The Tushar Mountains lies on the eastern boundary of the county,

reaching to 12,000 feet (3,700 m) in elevation and providing water for

Iron County - south

Sevier County - northeast

- Garfield County southeast
- Protected areas [edit]

Piute County - east

 Fishlake National Forest (part) Indian Peak State Game Management Area

Minersville National Forest (part)

Historical population

Pop.

3,918

%±

155.7%

95.2%

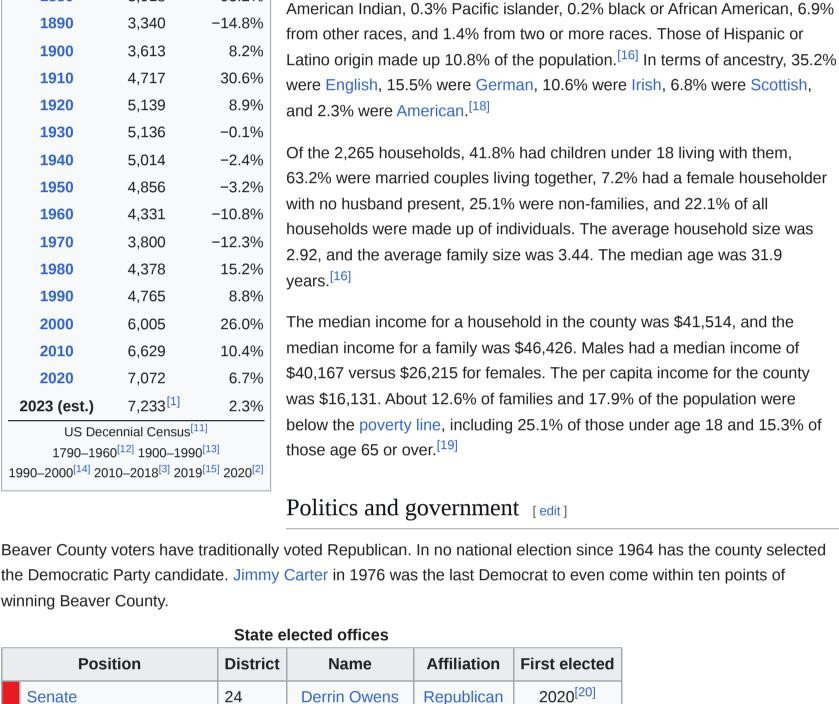
[8]

Census

1880

1860 785 2,007 1870

Demographics [edit]



were English, 15.5% were German, 10.6% were Irish, 6.8% were Scottish. Of the 2,265 households, 41.8% had children under 18 living with them, 63.2% were married couples living together, 7.2% had a female householder with no husband present, 25.1% were non-families, and 22.1% of all households were made up of individuals. The average household size was 2.92, and the average family size was 3.44. The median age was 31.9 years.[16] The median income for a household in the county was \$41,514, and the median income for a family was \$46,426. Males had a median income of \$40,167 versus \$26,215 for females. The per capita income for the county

Politics and government [edit] Beaver County voters have traditionally voted Republican. In no national election since 1964 has the county selected the Democratic Party candidate. Jimmy Carter in 1976 was the last Democrat to even come within ten points of State elected offices

First elected

 $2020^{[20]}$

 $2012^{[21]}$

2012^[22]

Republican

United States presidential election results for Beaver

County, Utah^[25] [hide]

No. ♦

542

541

687

668

816

55.59%

49.27%

60.89%

Democratic

% ♦

11.52%

10.54%

13.52%

21.53%

19.38%

24.02%

32.81%

31.64%

38.64%

Third party(ies)

No. ♦

48

403

40

74

28

58

243

403

10

% ♦

1.55%

16.09%

1.56%

2.94%

1.10%

2.58%

11.60%

19.09%

0.47%

2018^[23] Phil Lyman Republican 2014^[24] Mark Huntsman Nonpartisan

1996

1992

1988

1,164

1,040

1,286

Name

Derrin Owens

Evan Vickers

Merrill Nelson

28

68

73

14

Affiliation

Republican

Republican

Republican

Year + Cities [edit] % ♦ No. ♦ Beaver (county 2020 2,695 86.94% 357 seat) 2016 1,838 73.37% 264 Milford 2012 84.92% 346 2,174 Towns [edit] 2008 1,902 75.54% Map of Beaver County Minersville 2004 2,023 79.52% 493 municipalities 2000 1,653 73.40% Unincorporated

North Creek^[8] **Former**

communities [edit]

communities

Adamsville

Greenville

Manderfield

Cook Corner

[edit]

Senate

House of Representatives

House of Representatives

Board of Education

Communities [edit]

- Arago City Blueacre Cunningham Hill
- Murdock Nada Newhouse

Shauntie

Frisco

Lincoln

- Shenandoah City Smyths Sulphurdale
- Yellow Banks^[8] Recreation [edit]

Upton

Three Creeks

Education [edit]

See also [edit]

Utah portal

List of counties in Utah

References [edit] Specific

1. ^ a b "Annual Estimates of the Resident Population for

The American Discovery Trail traverses the county

Elk Mountain is home to the Eagle Point Ski area.

There is one school district, Beaver School District. [26]

running through both Beaver and Milford.

Counties: April 1, 2020 to July 1, 2023" ☑. United States Census Bureau. Retrieved March 24, 2024. 2. ^ a b 2020 Population and Housing State Data | Utah 2

3. ^ a b "State & County QuickFacts" ∠. United States

Census Bureau. Archived from the original ∠ on June 29,

- 5. ^ Van Cott, J. W., 1990, Utah Place Names, ISBN 0-87480-345-4 6. ^ "[[Newberry Library]]. Individual County Chronologies -Beaver County UT (accessed March 25, 2019)" 2.
- Tribune. Retrieved June 15, 2022. 8. ^ a b c d Beaver County UT Google Maps (accessed 13 March 2019) [™]
 - original

 on May 21, 2019. Retrieved March 14, 2019. 10. ^ "2010 Census Gazetteer Files" 2. US Census Bureau. August 22, 2012. Retrieved March 27, 2015.

11. ^ "US Decennial Census" 2. US Census Bureau.

Census Bureau. Retrieved March 27, 2015.

13, 2017, retrieved October 30, 2013

External links [edit]

Official website ☑

Retrieved March 27, 2015.

- 13. ^ Forstall, Richard L., ed. (March 27, 1995). "Population of Counties by Decennial Census: 1900 to 1990" d. US
- General Murphy, Miriam B. (1994), "Beaver County" ∠, in Powell, Allan Kent (ed.), Utah History Encyclopedia, Salt Lake

- 7 1984 1,516 **67.95**% 708 31.73% 0.31% 1,477 **68.47**% 621 28.79% 2.74% **1980**
- 1976 1,088 **52.41%** 963 46.39% 25 1.20% 64.88% 1972 1,332 682 33.22% 1.90% 989 50.87% 795 40.90% 8.23% 1968 160 39.98% 1,189 0 0.00% 1964 792 60.02% 1960 971 45.65% 1,156 54.35% 0 0.00% **53.60%** 1,030 46.40% 1956 1,190 0 0.00% **55.16%** 1,038 44.84% 0 1952 1,277 0.00% 46.69% 1,190 1948 1,057 52.56% 17 0.75% 45.88% 1,128 1944 958 54.02% 0.10% 45.78% 1,303 1940 1,101 54.18% 1 0.04% 913 40.38% 1,337 **59.13%** 0.49% 1936 11 1932 969 44.03% 1,218 55.34% 14 0.64% **54.98**% 936 44.78% 5 1928 1,149 0.24% 989 1924 **53.34%** 578 31.18% 287 15.48% 1920 1,056 **57.49%** 741 40.34% 40 2.18% 38.38% 1,291 1916 842 58.84% 61 2.78% 39.75% 24.59% 1912 671 602 35.66% 415 56.02% 714 **1908** 945 42.32% 28 1.66% 39.69% 869 593 32 1904 58.17% 2.14% **1900** 682 **51.90**% 629 47.87% 3 0.23% 0 1896 205 16.24% 1,057 83.76% 0.00% Rock Corral Recreation Area, an area of geologic interest managed by the BLM National Register of Historic Places listings in Beaver County, Utah

15. ^ "QuickFacts. Beaver County, Utah" ∠. Retrieved

16. ^ a b c "Profile of General Population and Housing

13, 2020. Retrieved January 23, 2016.

Characteristics: 2010 Demographic Profile Data" ☑. US Census Bureau. Archived from the original ♂ on February

17. ^ "Population, Housing Units, Area, and Density: 2010 -County" ☑. US Census Bureau. Archived from the

original

on February 13, 2020. Retrieved January 23,

18. ^ "Selected Social Characteristics in the US – 2006-2010

American Community Survey 5-Year Estimate" ☑. US Census Bureau. Archived from the original ☑ on February

American Community Survey 5-Year Estimates" №. US

Census Bureau. Archived from the original ∠ on February

19. ^ "Selected Economic Characteristics – 2006-2010

20. ^ "Senator Owens Utah Senate" ∠. senate.utah.gov.

November 15, 2021. Retrieved November 15, 2021.

23. ^ "Rep. Lyman, Phil" ∠. Utah House of Representatives.

Archived from the original ∠ on November 15, 2021.

May 17, 2020.

2016.

2011. Retrieved December 29, 2013. 4. ^ "Find a County" ☑. National Association of Counties. Archived from the original on July 4, 2012. Retrieved June 7, 2011.

March 25, 2019. 7. ^ "1 in 4 employees in this Utah county work for one company — and it's cutting jobs" ☑. The Salt Lake

Archived from the original

on March 6, 2016. Retrieved

(accessed March 13, 2019)" ∠. Archived from the

9. ^ " "Find an Altitude/Beaver County UT" Google Maps

- 12. ^ "Historical Census Browser" ☑. University of Virginia Library. Retrieved March 27, 2015.
- 14. ^ "Census 2000 PHC-T-4. Ranking Tables for Counties: 1990 and 2000" (PDF). US Census Bureau. April 2, 2001. Retrieved March 27, 2015.
- Retrieved November 16, 2021. 21. ^ "Senator Vickers Utah Senate" ∠. senate.utah.gov. Retrieved November 15, 2021.

22. ^ "Rep. Nelson, Merrill F." ∠ Utah House of

Retrieved November 15, 2021.

13, 2020. Retrieved January 23, 2016.

13, 2020. Retrieved January 23, 2016.

- 24. ^ "Mark Huntsman" . www.schools.utah.gov. Archived from the original 2 on November 15, 2021. Retrieved November 15, 2021.
- 25. ^ Leip, David. "Atlas of US Presidential Elections" \(\mathbb{Z}\). uselectionatlas.org. Retrieved March 30, 2018. 26. ^ "2020 CENSUS - SCHOOL DISTRICT REFERENCE MAP: Beaver County, UT" (PDF). U.S. Census
- Bureau. Retrieved September 28, 2024. Text list ∠


Wikimedia Commons has media related to **Beaver**

City UT: University of Utah Press, ISBN 0874804256, OCLC 30473917 ☑, archived from the original ☑ on January

County, Utah. V • T • E Places adjacent to Beaver County, Utah [show] Municipalities and communities of Beaver County, Utah, United States V • T • E [show] V • T • E **State of Utah** [show] Authority control databases show Categories: Utah counties | Beaver County, Utah | 1856 establishments in Utah Territory Populated places established in 1856



MediaWiki



This page was last edited on 29 September 2024, at 02:58 (UTC).